Driving Directions

Downtown Pittsburgh

Directions

- 1. Cross the 7th Street Bridge
- 2. 7th Street Bride becomes Sandusky Street
- Sandusky Street becomes E Commons/Allegheny Center
- 4. Continue on E Commons until it becomes South Commons and enter Gate 4 Parking Garage

Pittsburgh International Airport

Directions

- 1. Get on I-376 E in Findlay Township from Airport Blvd
- 2. Follow I-376 E to Reedsdale St in Pittsburgh. Exit from I-279
- 3. Take Ridge Avenue to W Commons
- 4. Continue on W Commons until it becomes S Commons and enter Gate 4 Parking Garage



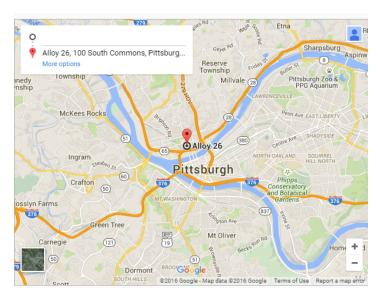
Directions

- 1. Take I-376 W towards Pittsburgh
- 2. Follow I-376 W/US-22 to Fort Pitt Blvd in Pittsburgh
- 3. Take Exit 71A towards Grant Street
- 4. Get on I-279 North
- 5. Take Exit 1B towards Reedsdale St
- 6. Take Ridge Street to W Commons
- 7. Continue on W Commons until it becomes S Commons and enter Gate 4 Parking Garage

North of the City

Directions

- 1. Take 279 South to Downtown
- 2. Take exit 2B at East Street Exit
- 3. Right on North Street
- 4. Turn left onto Federal Street
- 5. Continue on W Commons
- 6. Continue on W Commons until it becomes S Commons and enter Gate 4 Parking Garage



Navigating the Garage – Entry into Gate 4

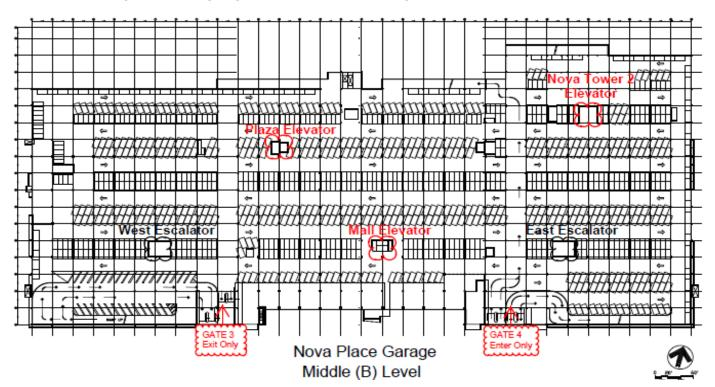
• Middle (B) Level

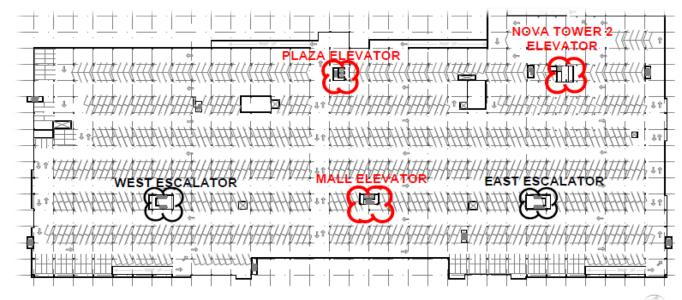
- o Parking on the Middle (B) level allows the easiest access to Alloy 26
- o Enter through the left most lanes
- Park as close to the Mall Elevators, Escalators or Stairwell if available, and take stairs up to the Plaza level.
- After exiting the stairs, turn right toward Alloy 26
- o If parking is closer to the Plaza Elevator or Stairwell, after exiting on level, "P" Plaza turn right out of the elevators
- o Then walk through the entry doors to the concourse and turn left towards Alloy 26

Lower (C) Level

- o If (B) level is full, there is a down ramp in the northeast corner of the garage that leads you to the (C) or lower level
- o Parking as close to the Mall and Plaza elevator or stairs still applies for the (C) level.
- o The directions to Alloy 26 are also the same once when getting to the "P" Plaza level.

• Below are diagrams of the garages in order for easier navigation






Nova Place Garage Lower (C) Level

Parking

- We suggest using Gate 4 of the Nova Place Properties
- It is located at 100 S Commons
- It allows the most convenient access to Alloy 26
- On-street parking is also available and is free after 6pm Monday-Saturday



Street Parking

- If parking on the street in the U on Allegheny Square East, as shown in the picture below, for an evening event please follow these instructions (Shown in pictures on the following page)
 - After parking, proceed to the steps that are in front of the Nova Place Concourse (2)
 - After going up the steps, make a right along the Plaza. You will see the Union Fitness center.
 (3)
 - o Proceed until reaching the middle gap/entrance, and make a left. (4)
 - o Enter the mall concourse through the door on the left
 - Make a left once through the doors and Alloy 26 will be on the right side (5)









Mass Transit

*Available loops in ()

South Commons at Federal Street (13, 16)

Directions

- 1. Exit bus stop and walk towards 100 S Commons
- 2. Enter main entrance stairs (Across from the Post Office)
- 3. Go to the top of the stairs, and take additional stairs until you cannot go any higher.
- 4. Enter concourse through glass doors and Alloy 26 will be on your right

East Ohio Opposite Union Place (1,2,4,6,12)

Directions

- 1. Exit bus and make a left onto East Commons
- 2. Continue you on E Commons
- 3. Make a right onto S Commons
- 4. Enter main entrance stairs (Across from the Post Office)
- 5. Go to the top of the stairs, and take additional stairs until you cannot go any higher.
- 6. Enter concourse through glass doors and Alloy 26 will be on your right

East Commons at North Commons (13,16)

Directions

- 5. Exit Bus stop and walk on East Commons towards the City
- 6. Continue on East Commons
- 7. Make a right onto S Commons
- 8. Enter main entrance stairs (Across from the Post Office)
- 9. Go to the top of the stairs, and take additional stairs until you cannot go any higher.
- 10. Enter concourse through glass doors and Alloy 26 will be on your right

North Ave at Federal Street (13,15,16,17,54)

Directions

- 1. Exit Bus stop and walk on Federal Street towards the city
- 2. Make a right onto N Commons
- 3. Continue on N Commons
- 4. Make a left onto W Commons
- 5. Continue on W Commons
- 6. Make a left onto S Common
- 7. Enter main entrance stairs (Across from the Post Office)
- 8. Go to the top of the stairs, and take additional stairs until you cannot go any higher.
- 9. Enter concourse through glass doors and Alloy 26 will be on your right

Ridge Ave at West Commons (54)

Directions

- 1. Exit Bus stop and walk on W Commons towards the city
- 2. Continue on W Commons
- 3. Make a left on S Commons
- 4. Enter main entrance stairs (Across from the Post Office)
- 5. Go to the top of the stairs, and take additional stairs until you cannot go any higher.
- 6. Enter concourse through glass doors and Alloy 26 will be on your right

Northside Station (T)

Directions

- 1. Exit T Station and head east on W General Robinson St toward Mazeroski Way (Towards PNC Park)
- 2. Make a left on Federal Street
- 3. Continue on Federal Street until it becomes S Commons
- 4. Enter main entrance stairs (Across from the Post Office)
- 5. Go to the top of the stairs, and take additional stairs until you cannot go any higher.
- 6. Enter concourse through glass doors and Alloy 26 will be on your right

Anderson at General Robinson (2,4,7,8,12)

Directions

- 1. Exit bus stop and walk on Anderson Ave away from the city
- 2. Turn left on E Lacock St
- 3. Turn right on Federal Street
- 4. Continue on Federal Street until it becomes S Commons
- 5. Enter main entrance stairs (Across from the Post Office)
- 6. Go to the top of the stairs, and take additional stairs until you cannot go any higher.
- 7. Enter concourse through glass doors and Alloy 26 will be on your right

Sandusky at Stockton (1,2,4,6,7,8,11,12,13,15,16,17)

Directions

- 1. Exit bus stop and head north on Sandusky St toward Stockton Ave
- 2. Make a slight right onto S Commons
- 3. Enter main entrance stairs (Across from the Post Office)
- 4. Go to the top of the stairs, and take additional stairs until you cannot go any higher.
- 5. Enter concourse through glass doors and Alloy 26 will be on your right